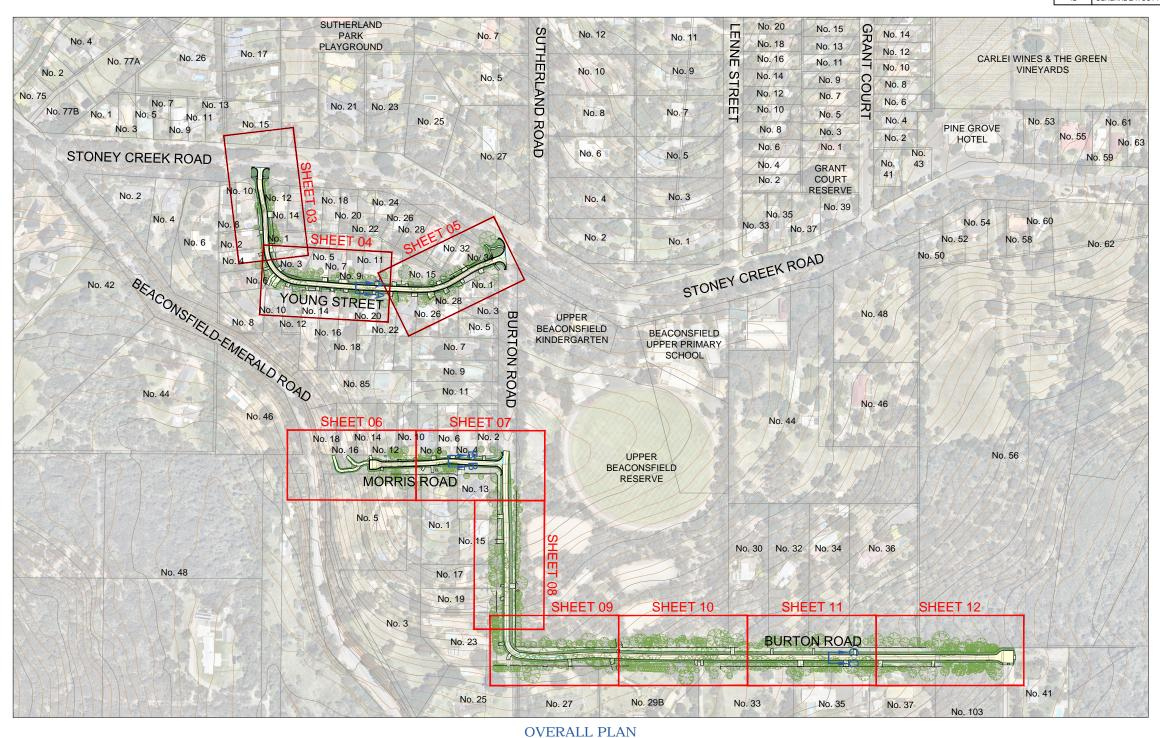

ROAD AND DRAINAGE RECONSTRUCTION WORKS

STONEY CREEK CATCHMENT, BEACONSFIELD UPPER

DRAWING INDEX

SHEET No.	TITLE
1	TITLE SHEET - DRAWING INDEX & OVERALL PLAN
2	TYPICAL SECTIONS A-A, B-B & C-C
3	GENERAL LAYOUT PLAN
4	GENERAL LAYOUT PLAN
5	GENERAL LAYOUT PLAN
6	GENERAL LAYOUT PLAN
7	GENERAL LAYOUT PLAN
8	GENERAL LAYOUT PLAN
9	GENERAL LAYOUT PLAN
10	GENERAL LAYOUT PLAN
11	GENERAL LAYOUT PLAN
12	GENERAL LAYOUT PLAN









IGINAL SCALE & SHEET SIZE	LOCAL GOVERNMENT AREA
AS SHOWN @ A1	SHIRE OF CARDINIA
GHT DATUM	CLIENT
AHD	
ORDINATE DATUM	
MGA 94 ZONE 55	
RVEY DATE	Cardinia
03-08-2021	Odiania
RIAL IMAGE DATE	CLIENT PROJECT MANAGER / CONTACT
12-12-2020	DANIEL POTTER CARDINIA SHIRE COUNCIL

COMMUNITY CONSULTATION PLAN

ROAD AND DRAINAGE RECONSTRUCTION WORKS

STONEY CREEK CATCHMENT, BEACONSFIELD UPPER

SHEET No.

01 OF 12

VERSION

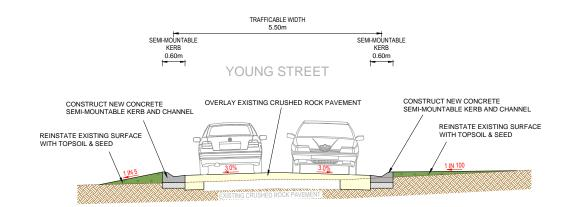
01

DWG No.

PC21019 -01 - 01

PC21019

TITLE SHEET - DRAWING INDEX & OVERALL PLAN



SEMI-MOUNTABLE
KERB
0.60m
MORRIS ROAD

CONSTRUCT NEW CONCRETE
SEMI-MOUNTABLE KERB AND CHANNEL

CONSTRUCT NEW CONCRETE
SEMI-MOUNTABLE KERB AND CHANNEL

REINSTATE EXISTING SURFACE
WITH TOPSOIL & SEED

1 IN 100

SEXISTING CRUSHED ROCK PAVEMENT

SEMI-MOUNTABLE
KERB
0.60m

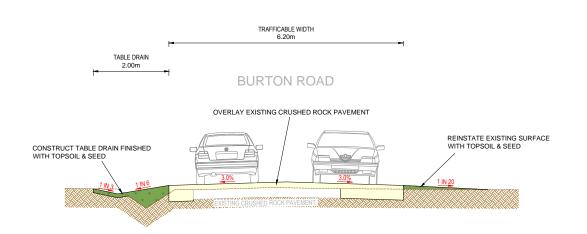
CONSTRUCT NEW CONCRETE
SEMI-MOUNTABLE KERB AND CHANNEL

REINSTATE EXISTING SURFACE
WITH TOPSOIL & SEED


TRAFFICABLE WIDTH 5.50m

SECTION A-A - YOUNG STREET

1 0.5 0 1 2 1:50 @ A1 1:100 @ A3











	ORIGINAL SCALE & SHEET SIZE	LOCAL GOVERNMENT AREA
	AS SHOWN @ A1	SHIRE OF CARDINIA
	HEIGHT DATUM	CLIENT
-	AHD	
	COORDINATE DATUM	
	MGA 94 ZONE 55	
	SURVEY DATE	Cardinia
	03-08-2021	Odramia
	AERIAL IMAGE DATE	CLIENT PROJECT MANAGER / CONTACT
	12-12-2020	DANIEL POTTER CARDINIA SHIRE COUNCIL

COMMUNITY CONSULTATION PLAN

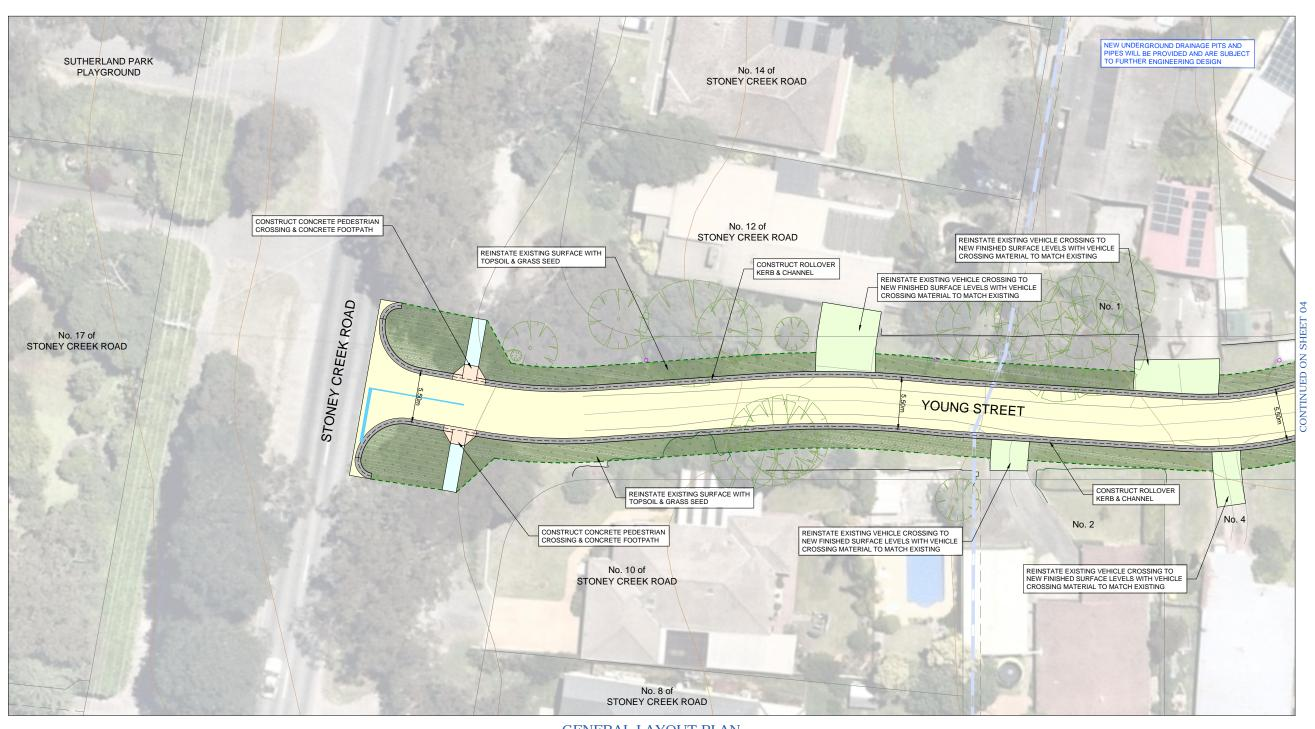
ROAD AND DRAINAGE RECONSTRUCTION WORKS

STONEY CREEK CATCHMENT, BEACONSFIELD UPPER

SECTIONS A-A, B-B & C-C

PC21019
SHEET No.
02 OF 12
VERSION
01
DWG No.
PC21019 -02 - 01











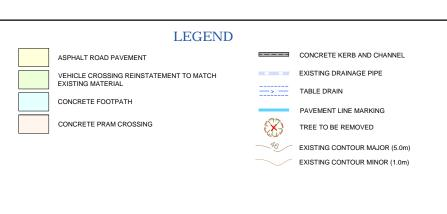
0	IL CONSULTING PTY LTD	PROCIV
2	ABN 51 759 386 092	
4	H HWY, RINGWOOD VIC 3134	SUITE 9, 12 MAROONDAI
4	OX 164, RINGWOOD VIC 3134	PO Bo
4	P: (03) 8644 6834	
u 4	E: info@procivil.com.au	
u	www.procivil.com.au	
7	TECHNICAL PEER REVIEW	CIVIL ENGINEERING DESIGN
- [CHRIS PROCTOR	KURT CHAMBERLAIN

ORIENTATION	ORIGINAL SCALE & S
п	AS SHOWN
	HEIGHT DATUM
	AHD
	COORDINATE DATU
UD	MGA 94 ZO
	SURVEY DATE
	03-08-20
Ш	AERIAL IMAGE DATE
OR AS SHOWN	12-12-20

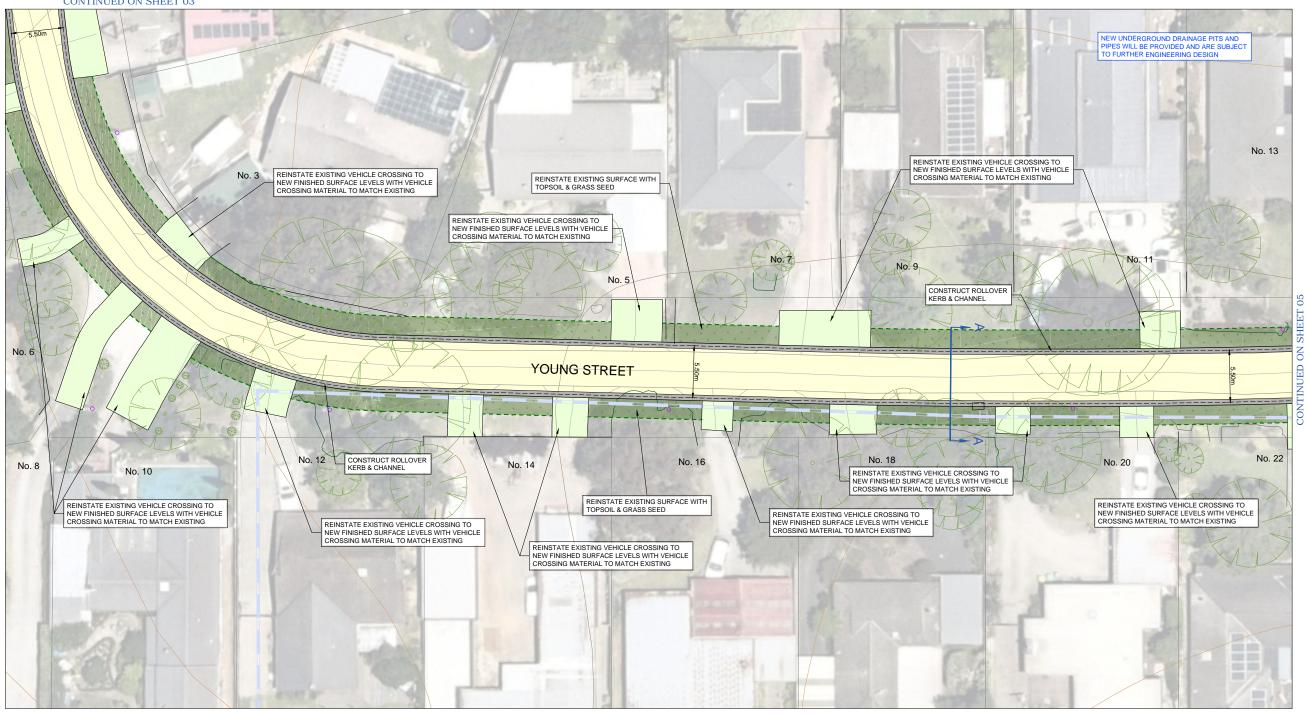
ORIGINAL SCALE & SHEET SIZE	LOCAL GOVERNMENT AREA
AS SHOWN @ A1	SHIRE OF CARDINIA
HEIGHT DATUM	CLIENT
AHD	
COORDINATE DATUM	
MGA 94 ZONE 55	
SURVEY DATE	Cardinia
03-08-2021	Odrainia
AERIAL IMAGE DATE	CLIENT PROJECT MANAGER / CONTACT
12-12-2020	DANIEL POTTER CARDINIA SHIRE COUNCIL

GENERAL LAYOUT PLAN

PC21019
SHEET No.
03 OF 12
VERSION
01
DWG No.
PC21019 -03 - 01

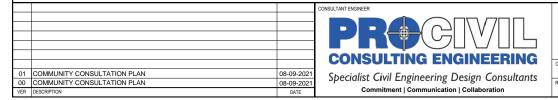


CONTINUED ON SHEET 03



GENERAL LAYOUT PLAN





ORI	IL CONSULTING PTY LTD	PROCIV	
1	ABN 51 759 386 092		
1	H HWY, RINGWOOD VIC 3134	SUITE 9, 12 MAROONDAI	
1	OX 164, RINGWOOD VIC 3134	PO Bo	
ı	P: (03) 8644 6834		
Le	E: info@procivil.com.au		
٦٢	www.procivil.com.au		
1	TECHNICAL PEER REVIEW	CIVIL ENGINEERING DESIGN	
1	CHRIS PROCTOR	KURT CHAMBERLAIN	


ORIENTATION	ORIO
	HEIG
+4+	coo
	SUR
u	AER
OR AS SHOWN	

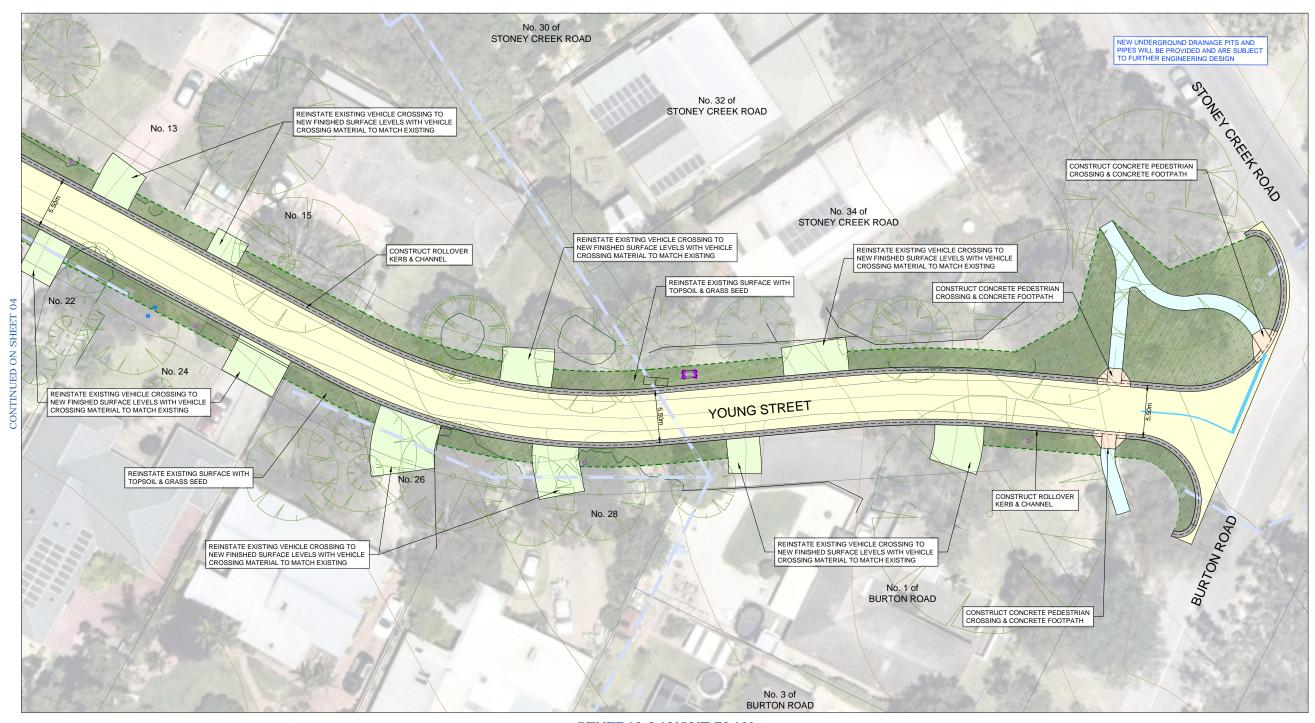
ORIGINAL SCALE & SHEET SIZE	LOCAL GOVERNMENT AREA
AS SHOWN @ A1	SHIRE OF CARDINIA
HEIGHT DATUM	CLIENT
AHD	
COORDINATE DATUM	
MGA 94 ZONE 55	
SURVEY DATE	Cardinia
03-08-2021	Oalailia
AERIAL IMAGE DATE	CLIENT PROJECT MANAGER / CONTACT
12-12-2020	DANIEL POTTER CARDINIA SHIRE COUNCIL

COMMUNITY CONSULTATION PLAN **ROAD AND DRAINAGE RECONSTRUCTION WORKS** STONEY CREEK CATCHMENT, BEACONSFIELD UPPER

GENERAL LAYOUT PLAN

PC21019 04 of 12 01 PC21019 -04 -









Commitment | Communication | Collaboration

01 COMMUNITY CONSULTATION PLAN

00 COMMUNITY CONSULTATION PLAN

PROCIV	IL CONSULTING PTY LTD	(
I ROCIV	ABN 51 759 386 092	ı
SUITE 9, 12 MAROONDAI	H HWY, RINGWOOD VIC 3134	ı
PO BO	OX 164, RINGWOOD VIC 3134	ı
	P: (03) 8644 6834	ı
	E: info@procivil.com.au	ı
	www.procivil.com.au	ı
CIVIL ENGINEERING DESIGN	TECHNICAL PEER REVIEW	ı
KURT CHAMBERLAIN	CHRIS PROCTOR	ı
REGISTERED & CHARTERED PROFESSIONA	L ENGINEER	ı
CHRIS PROCTOR		ı

ORIENTATION	ORIGINAL SCALE & SHEE
	AS SHOWN @
	HEIGHT DATUM
	AHD
	COORDINATE DATUM
	MGA 94 ZONE 5
	SURVEY DATE
	03-08-2021
•	AERIAL IMAGE DATE
OR AS SHOWN	12-12-2020

EET SIZE	LOCAL GOVERNMENT AREA
⊉ A1	SHIRE OF CARDINIA
	CLIENT
E 55	
<u>!</u> 1	Cardinia
0	CLIENT PROJECT MANAGER / CONTACT DANIEL POTTER CARDINIA SHIRE COUNCIL


COMMUNITY CONSULTATION PLAN

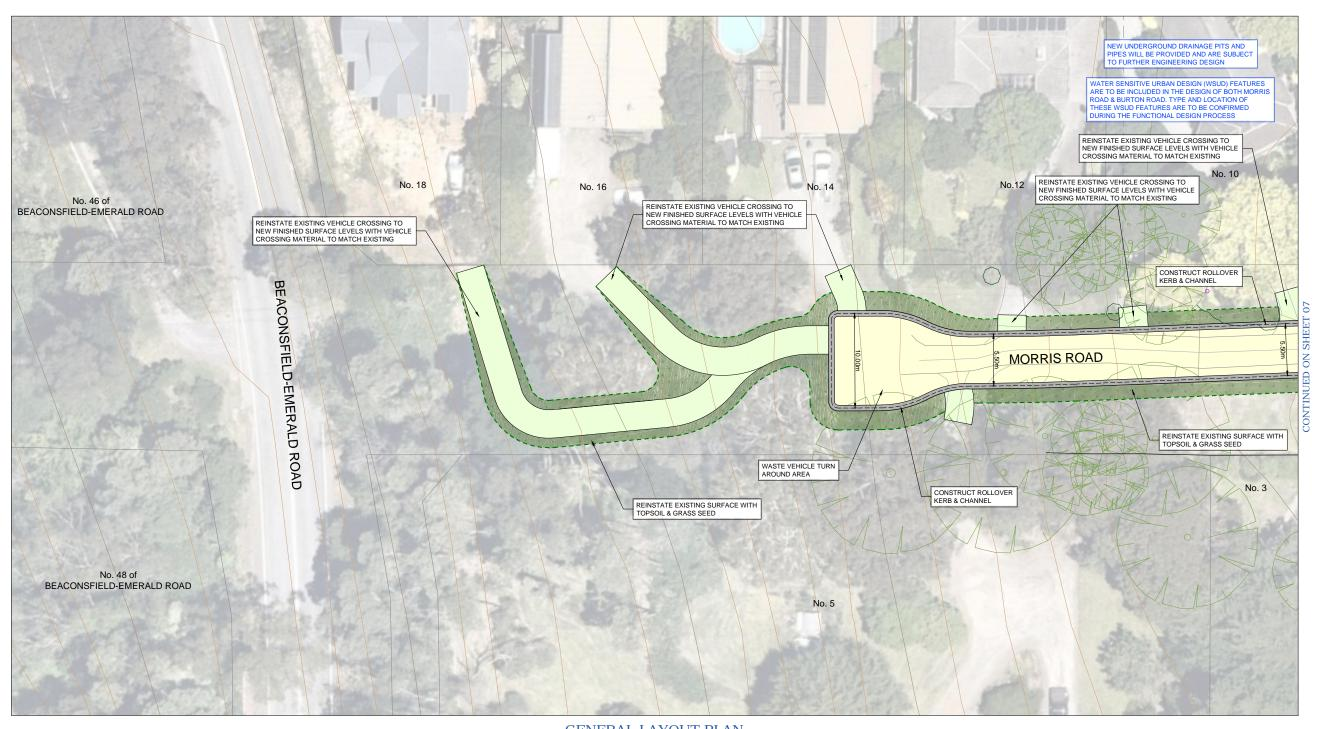
ROAD AND DRAINAGE RECONSTRUCTION WORKS

STONEY CREEK CATCHMENT, BEACONSFIELD UPPER

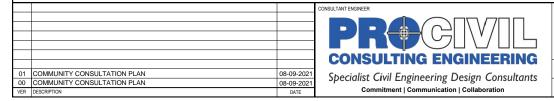
GENERAL LAYOUT PLAN

PC21019
SHEET No.
05 OF 12
VERSION
01
DWG No.
PC21019 -05 - 01









IL CONSULTING PTY LTD	OF
	ı
HWY, RINGWOOD VIC 3134	ı
OX 164, RINGWOOD VIC 3134	l
P: (03) 8644 6834	l
	ء ا
www.procivil.com.au	
TECHNICAL PEER REVIEW	1
CHRIS PROCTOR	
	ABN 51 759 386 092 H HWY, RINGWOOD VIC 3134 DX 164, RINGWOOD VIC 3134 P: (03) 8644 6834 E: info@procivil.com.au www.procivil.com.au TECHNICAL PEER REVIEW

ORIENTATION	ORIGINAL SCALE & S
п	AS SHOWN
	HEIGHT DATUM
	AHD
	COORDINATE DATUM
	MGA 94 ZOI
	SURVEY DATE
	03-08-20
Ш	AERIAL IMAGE DATE
OR AS SHOWN	12-12-20

	ORIGINAL SCALE & SHEET SIZE AS SHOWN @ A1	LOCAL GOVERNMENT AREA SHIRE OF CARDINIA
	HEIGHT DATUM AHD	CLIENT
	COORDINATE DATUM MGA 94 ZONE 55	
	SURVEY DATE 03-08-2021	Cardinia
	AERIAL IMAGE DATE 12-12-2020	CLIENT PROJECT MANAGER / CONTACT DANIEL POTTER CARDINIA SHIRE COUNCIL
_	12-12-2020	DANIEL FOTTER CARDINIA SHIRE COUNCIL

GENERAL LAYOUT PLAN

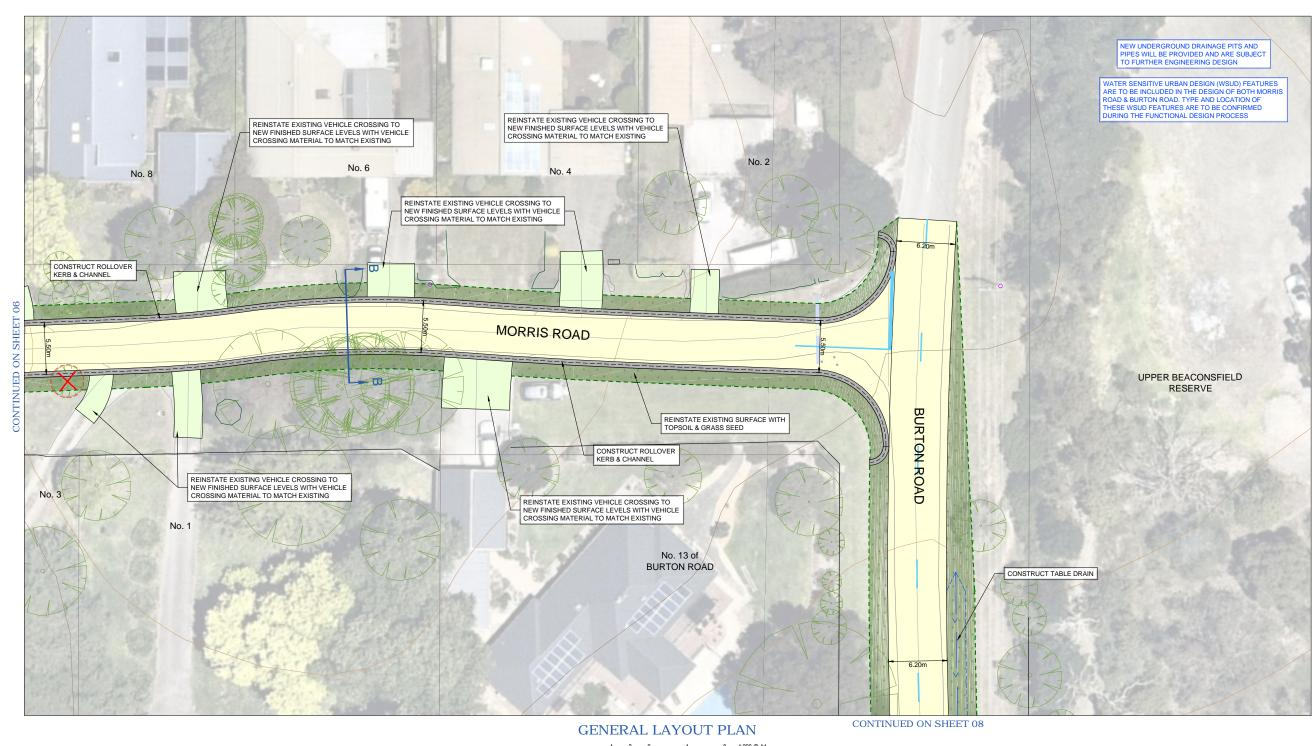
06 OF 12

VERSION
01

DWG No.
PC21019 -06 - 01

PC21019







			CONSULTANT ENGINEER
			CONSULTING ENGINEERING
			CONSOLITING ENGINEERING
01	COMMUNITY CONSULTATION PLAN	08-09-2021	Specialist Civil Engineering Design Consultants
00	COMMUNITY CONSULTATION PLAN	08-09-2021	
/ER	DESCRIPTION	DATE	Commitment Communication Collaboration

OR	IL CONSULTING PTY LTD	PROCIV
	ABN 51 759 386 092	
	H HWY, RINGWOOD VIC 3134	SUITE 9, 12 MAROONDAI
	OX 164, RINGWOOD VIC 3134	PO Bo
	P: (03) 8644 6834	
_	E: info@procivil.com.au	
	www.procivil.com.au	
	TECHNICAL PEER REVIEW	CIVIL ENGINEERING DESIGN
	CHRIS PROCTOR	KURT CHAMBERLAIN

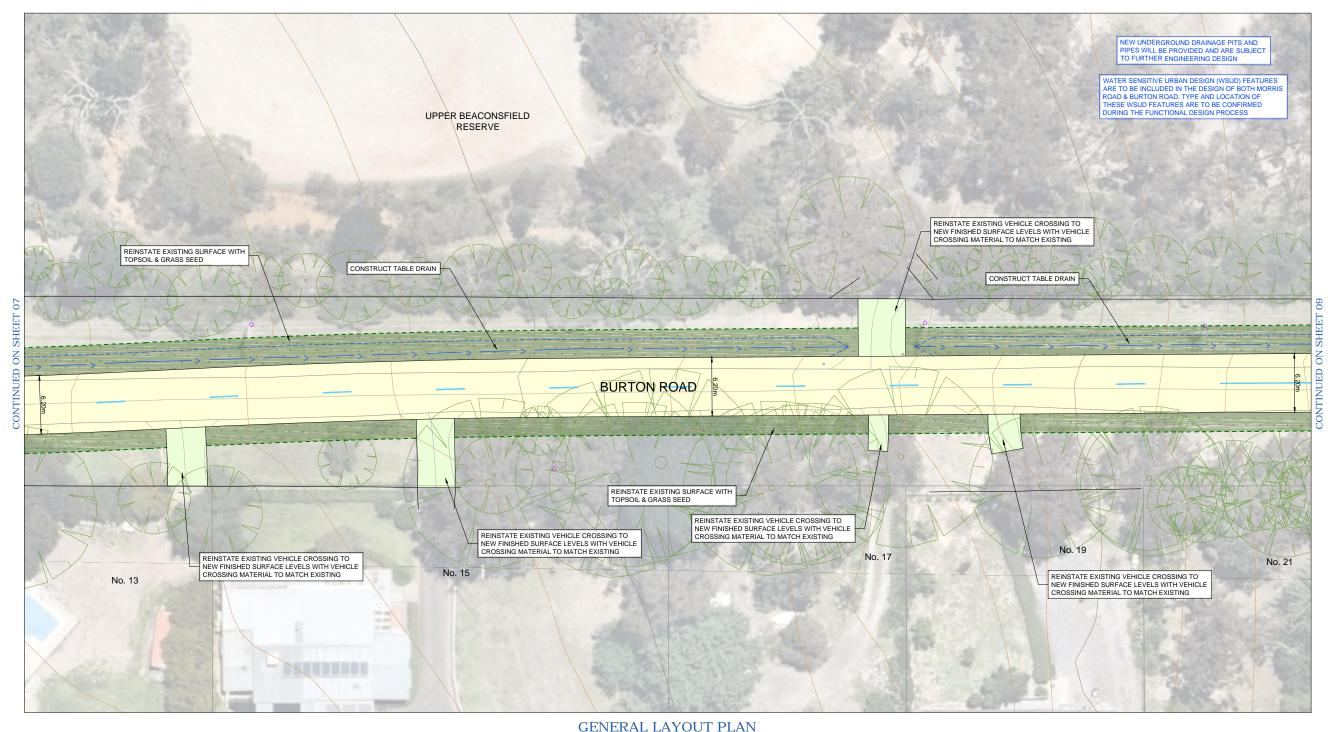
OR AS SHOWN	

ORIGINAL SCALE & SHEET SIZE	LOCAL GOVERNMENT AREA
AS SHOWN @ A1	SHIRE OF CARDINIA
HEIGHT DATUM	CLIENT
AHD	
COORDINATE DATUM	
MGA 94 ZONE 55	
SURVEY DATE	Cardinia
03-08-2021	oaranna
AERIAL IMAGE DATE	CLIENT PROJECT MANAGER / CONTACT
12-12-2020	DANIEL POTTER CARDINIA SHIRE COUNCIL

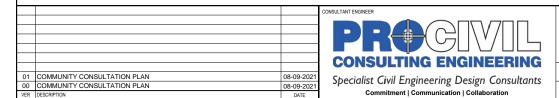
GENERAL LAYOUT PLAN

PC21019 07 or 12 01 PC21019 -07 - 0









0	IL CONSULTING PTY LTD	PROCIV	
2	ABN 51 759 386 092		
4	HWY, RINGWOOD VIC 3134	SUITE 9, 12 MAROONDAH	
4	DX 164, RINGWOOD VIC 3134	PO BO	
4	P: (03) 8644 6834		
	E: info@procivil.com.au		
u	www.procivil.com.au		
٦	TECHNICAL PEER REVIEW	CIVIL ENGINEERING DESIGN	
	CHRIS PROCTOR	KURT CHAMBERLAIN	

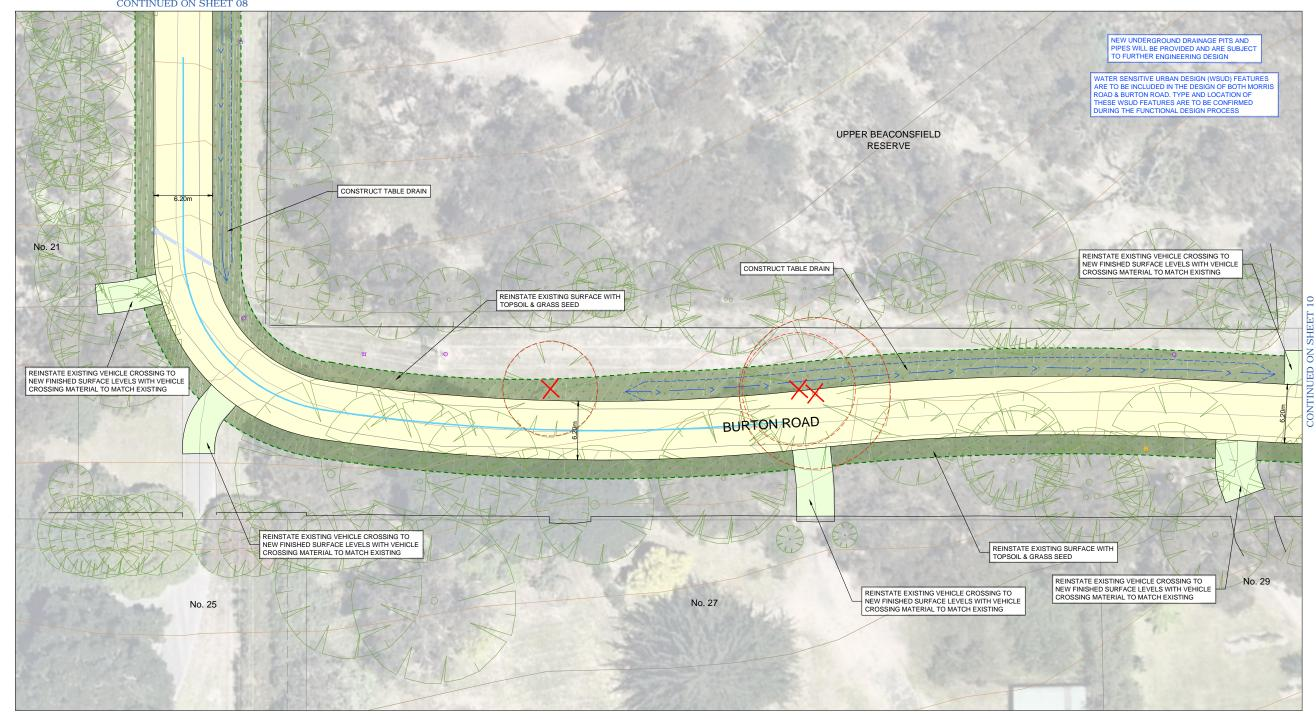
ORIENTATION	ORIG
	HEIG
	C00
	SUR
LI OR AS SHOWN	AERI

ORIGINAL SCALE & SHEET SIZE AS SHOWN @ A1 HEIGHT DATUM ALID CLIENT		
HEIGHT DATUM CLIENT	ORIGINAL SCALE & SHEET SIZE	
CEEN	AS SHOWN @ A1	SHIRE OF CARDINIA
AHD	HEIGHT DATUM	CLIENT
AIID	AHD	
COORDINATE DATUM	COORDINATE DATUM	
MGA 94 ZONE 55	MGA 94 ZONE 55	
SURVEY DATE Cardinia	SURVEY DATE	Cardinia
03-08-2021	03-08-2021	Odiania
AERIAL IMAGE DATE CLIENT PROJECT MANAGER / CONTACT		
12-12-2020 DANIEL POTTER CARDINIA SHIRE COUNCIL	12-12-2020	DANIEL POTTER CARDINIA SHIRE COUNCIL

GENERAL LAYOUT PLAN

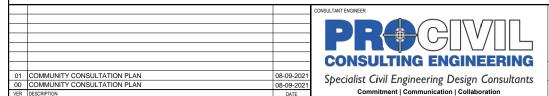
PC21019 08 of 12 01 PC21019 -08 - 0





GENERAL LAYOUT PLAN





SUITE 9, 12 MAROONDAH HWY, RINGWOOD VIC 3134 PO BOX 164, RINGWOOD VIC 3134 P: (03) 8644 6834 E: info@procivil.com.au www.procivil.com.au ECHNICAL PEER REVIEW KURT CHAMBERLAIN CHRIS PROCTOR

ORIENTATION	OR
П	
	HEI
	CO
	SUF
Ц	AEF
OR AS SHOWN	


ORIGINAL SCALE & SHEET SIZE AS SHOWN @ A1	SHIRE OF CARDINIA
HEIGHT DATUM	CLIENT
AHD	
COORDINATE DATUM	
MGA 94 ZONE 55	
SURVEY DATE	Cardinia
03-08-2021	oaranna
AERIAL IMAGE DATE	CLIENT PROJECT MANAGER / CONTACT
12-12-2020	DANIEL POTTER CARDINIA SHIRE COUNCIL

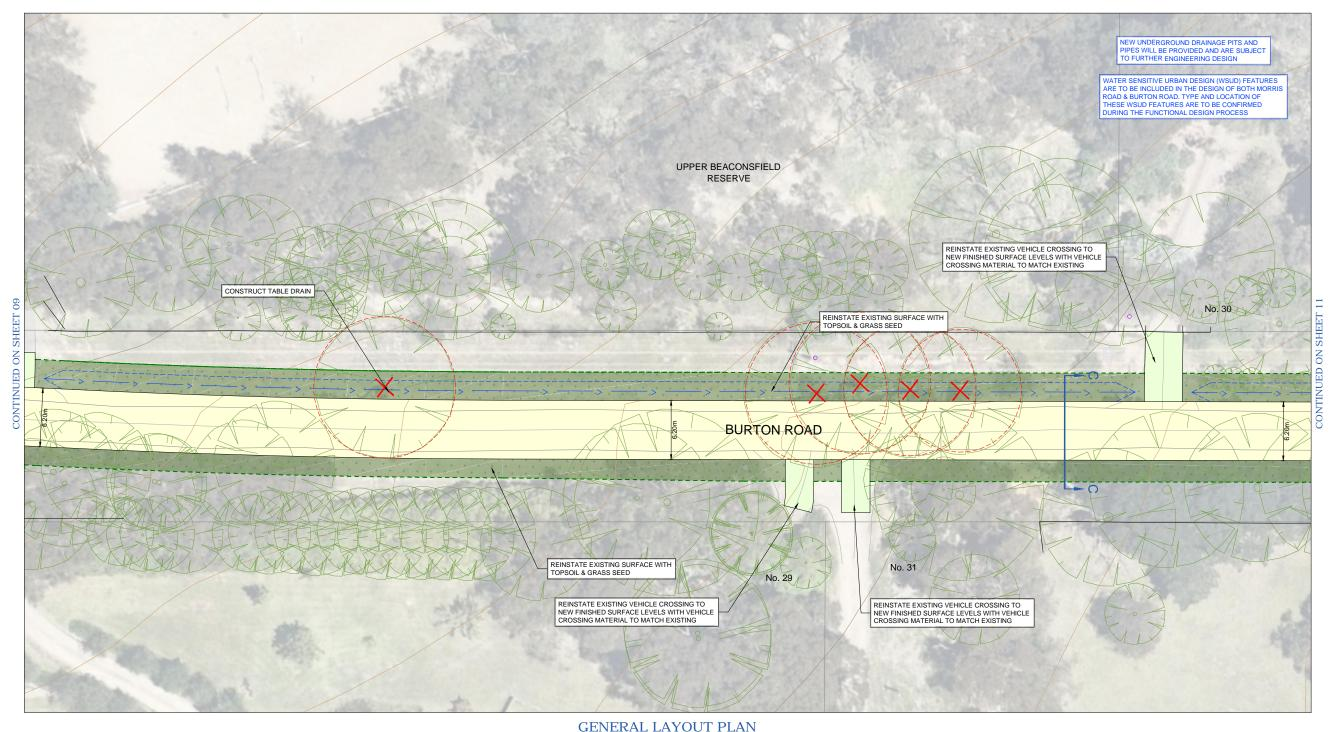
COMMUNITY CONSULTATION PLAN **ROAD AND DRAINAGE RECONSTRUCTION WORKS** STONEY CREEK CATCHMENT, BEACONSFIELD UPPER

GENERAL LAYOUT PLAN

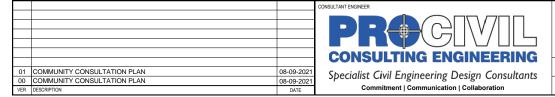
09 of 12 01 PC21019 -09 - 0

PC21019











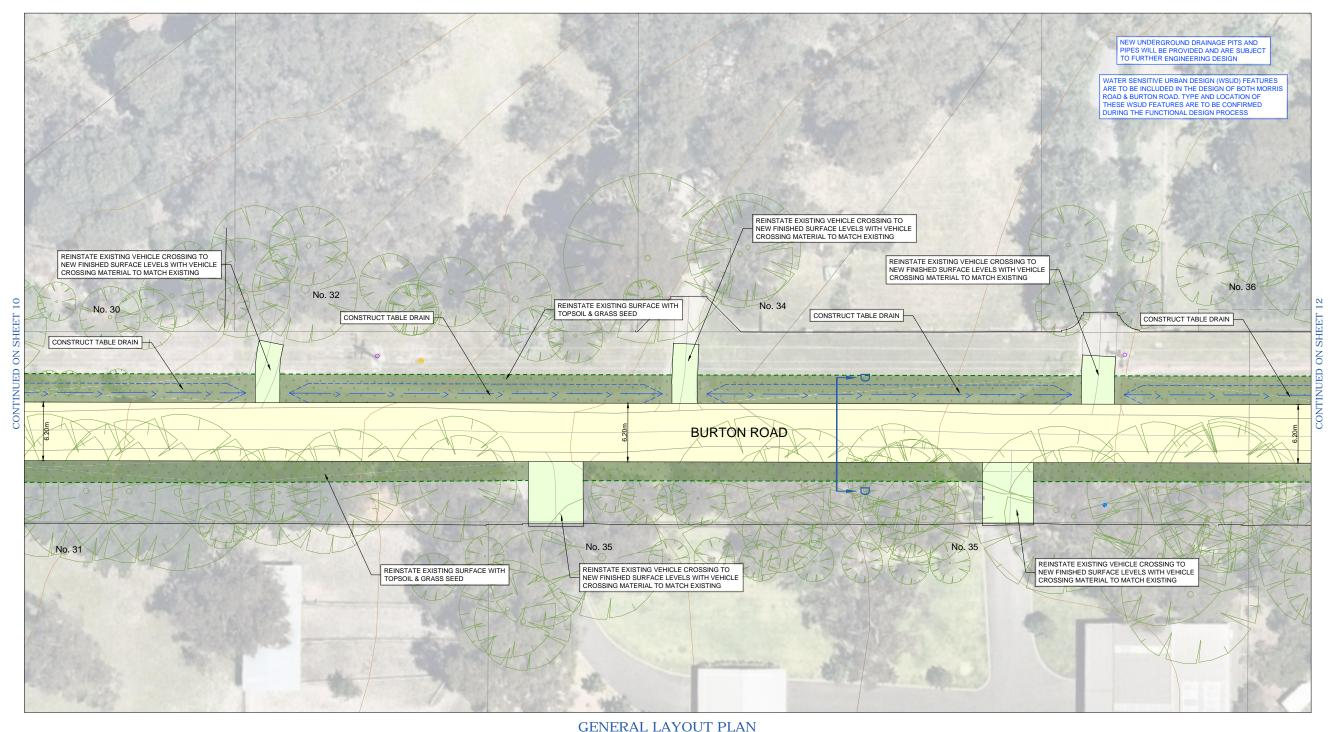


ORIGINAL SCALE & SHEET SIZE	LOCAL GOVERNMENT AREA	
AS SHOWN @ A1	SHIRE OF CARDINIA	
HEIGHT DATUM	CLIENT	
AHD		
COORDINATE DATUM		
MGA 94 ZONE 55		
SURVEY DATE	Cardinia	
03-08-2021	Odramia	
AERIAL IMAGE DATE	CLIENT PROJECT MANAGER / CONTACT	
12-12-2020	DANIEL POTTER CARDINIA SHIRE COUNCIL	

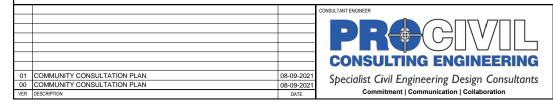
GENERAL LAYOUT PLAN

PC21019 10 of 12 01 PC21019 -10 - 0











ORIENTATION	ORIGINAL
п	AS
	HEIGHT D
	COORDIN
	M
	SURVEY [
	(
Ш	AERIAL IN
OR AS SHOWN	1

ORIGINAL SCALE & SHEET SIZE AS SHOWN @ A1	LOCAL GOVERNMENT AREA SHIRE OF CARDINIA
HEIGHT DATUM AHD	CLIENT
COORDINATE DATUM MGA 94 ZONE 55	
SURVEY DATE 03-08-2021	Cardinia
AERIAL IMAGE DATE 12-12-2020	CLIENT PROJECT MANAGER / CONTACT DANIEL POTTER CARDINIA SHIRE COUNCIL

GENERAL LAYOUT PLAN

PC21019
SHEET NO.
11 OF 12
VERSION
01
DWG NO.
PC21019 -11 - 01

